

### Ohio Attorney General's Office Bureau of Criminal Investigation Investigative Report



2022-1564 Officer Involved Critical Incident - 1132 Ashwood Drive, South Charleston, OH (L)

Investigative Activity: Records Received

Involves: Cole Matthew White (S)

**Date of Activity:** 10/13/2022

Activity Location: - 1132 Ashwood Drive, South Vienna, OH 45369, Clark County

Author: SA Richard Ward, #55


### Narrative:

On Thursday, October 13, 2022, Ohio Bureau of Criminal Investigations Special Agent Richard Ward received the Ohio Fire Marshal report from Arson Investigator Tim Schreadley. The report indicated the cause of the fire was undetermined. Attached below is a copy of the report.

### Attachments:

Attachment # 01: State of Ohio Fire Marshal Report

This document is the property of the Ohio Bureau of Criminal Investigation and is confidential in nature. Neither the document nor its contents are to be disseminated outside your agency except as provided by law – a statute, an administrative rule, or any rule of procedure.



### INCIDENT REPORT

Official Law Enforcement Report - Unauthorized Dissemination is Prohibited

Incident Type: Fire / Undetermined Agency Incident ID:

2022-1437671

Result Type: Actual BATS ID: 1437671

Investigation Title:

Harmony Estates



### Incident Date/Time/Location

Status

Jurisdiction

Closed by Exceptional Means

Assisting

Start Date/Time

7/24/2022 10:41 Sunday

Address

1132 Ashwood Dr

City/State/Zip

County

South Charleston, 45368

Clark County

### **Investigator Information**

Name

Phone

**Email** 

Timothy L Schreadley

614-752-7106

timothy.schreadley@com.state.oh.us

Title

**Badge Number** 

Investigator

FM318

### **Property Use or Target Information**

Type

Subtype

Status

Residential

Manufactured/Mobile Home

Occupied And Operating

### **Custom Agency Information**

Type of

**Smoke Detector** 

Manufactured/Mo Present

bile Home

Single wide

Information Unknown

### INCIDENT REPORT

Official Law Enforcement Report - Unauthorized Dissemination is Prohibited

Incident Type: Fire / Undetermined Agency Incident ID: 2022-1437671

Result Type: Actual BATS ID: 1437671



Investigation Title: Harmony Estates

**Scene Details** 

**Motivational Factors** 

**Primary Motivation** 

Unknown Unknown **Group Involvements** 

No Hate Group

Area of Origin/Device Placement

Area of Origin

**Function Areas** 

Fire Descriptors

Area of Origin Subtype

Function areas, other

Fire Spread/Movement Patterns Flashover/Full Room Involvement Intensity (Heat) Patterns

Damage and Casualties

**Number of Fatalities** 

Number of Injured

**Primary Bias** 

3

**Primary Gov't Association** 

No Government Association

Miscellaneous Information

Other Agencies Involved

2022-1564 Ohio BCI Clark County SO, Ohio BCI

Lab Report Number

**Sky Conditions** 22-0337

Wind Speed/Direction **Precipitation** 

**External Case Number** 

17 MPH / SW Mostly Cloudy None

**Precipitation Amount** Humidity **Temperature** 

0.00 Inches 86F 67%

**Method of Entry** 

Unforced entry

Latitude Longitude

# THE REAL PROPERTY OF THE PARTY OF THE PARTY

39.928377

### **Ohio Division of State Fire Marshal**

### INCIDENT REPORT

Official Law Enforcement Report - Unauthorized Dissemination is Prohibited

Incident Type: Fire / Undetermined
Agency Incident ID: 2022-1437671

Result Type: Actual BATS ID: 1437671




Investigation Title:

Harmony Estates
-83.672435

**Investigator Right of Entry** 

Legal Mandate



### INCIDENT REPORT



Official Law Enforcement Report - Unauthorized Dissemination is Prohibited

Incident Type: Fire / Undetermined
Agency Incident ID: 2022-1437671

Result Type: Actual BATS ID: 1437671

STATE MARSHAL


Investigation Title:

Harmony Estates

## Mortgages

## **Mortgage Company**

unknown



Page:

# CHARLES HAS ALL OF THE BASS AL

### **Ohio Division of State Fire Marshal**

### INCIDENT REPORT

Official Law Enforcement Report - Unauthorized Dissemination is Prohibited

Incident Type: Fire / Undetermined
Agency Incident ID: 2022-1437671

Result Type: Actual BATS ID: 1437671

**Investigation Title:** Harmony Estates



### Insurance

Insurance Information
Insurance Company Name


Unknown

Insurance Holder

Insurance Coverage

**Insurance Company** 

**Insurance Agent** 







Official Law Enforcement Report - Unauthorized Dissemination is Prohibited

Incident Type: Fire / Undetermined Agency Incident ID: 2022-1437

Investigation Title:

Harmony Estates




### **Contact Arrival**

Requesting Person	Requesting Agency	Requested Date	Arrival Date	Scene Released Date
Captain Jim Farquer	Harmony Township FD	7/24/2022 4:02 PM	7/24/2022 5:03 PM	7/25/2022 5:00 PM

### **Additional Comments**

937-605-8825



### INCIDENT REPORT

Official Law Enforcement Report - Unauthorized Dissemination is Prohibited

Incident Type: Fire / Undetermined
Agency Incident ID: 2022-14376

| letermined | Result Type: Actual | 2022-1437671 | BATS ID: 1437671

Investigation Title: Harmony Estates



## **Person/Organization Information**

### Name

WHITE, COLE M

DOB

8/19/1994

0/17/177-

Sex

Juvenile

No

Relationship(s)

Deceased, Occupant, Owner

Race

**Ethnicity** 

Age at time of Incident

27

SSN

Height

5' 11"

Weight

175

### **Address Information**

### **Street Address**

1132 Ashwood Dr

City/State/Zip

County

South Charleston, OH

45368

Clark County

### INCIDENT REPORT

Official Law Enforcement Report - Unauthorized Dissemination is Prohibited

Incident Type: Fire / Undetermined
Agency Incident ID: 2022-1437671

Investigation Title: Harmony Estates



**Ethnicity** 

Weight

Name

ARBUCKLE, JODIE L

DOB

2/22/1975

Sex

F

Juvenile

No

Relationship(s)

Deceased, Non-Resident, Parent/Guardian

Height

5' 2"

Race

47 **SSN** 

175

Result Type: Actual

Age at time of Incident

BATS ID: 1437671

.

**Address Information** 

**Street Address** 

218 Selma Drive

City/State/Zip

Springfield, OH 45505

County

Clark

### INCIDENT REPORT

Official Law Enforcement Report - Unauthorized Dissemination is Prohibited

Incident Type: Fire / Undetermined Agency Incident ID: 2022-1437671

Result Type: Actual

BATS ID: 1437671



Investigation Title:

Harmony Estates

### Name

YATES, MATTHEW

DOB

11/25/1980

Sex

M

Juvenile

No

Relationship(s)

Deceased, Law Enforcement Official

Race

41

**Ethnicity** 

Age at time of Incident



Page:

### INCIDENT REPORT

Official Law Enforcement Report - Unauthorized Dissemination is Prohibited

Incident Type: Fire / Undetermined
Agency Incident ID: 2022-1437671

Result Type: Actual BATS ID: 1437671



Investigation Title: Harmony Estates

### **Attachments**


Filename

SFM 0001.JPG

Description

Date

7/27/2022



## SATURATION OF THE SALUTAL OF THE SAL

## **Ohio Division of State Fire Marshal**

### INCIDENT REPORT

Official Law Enforcement Report - Unauthorized Dissemination is Prohibited

Incident Type: Fire / Undetermined
Agency Incident ID: 2022-1437671

Result Type: Actual BATS ID: 1437671

FIRE MA

**Investigation Title:** Harmony Estates

SFM\_0002.JPG 7/27/2022



### INCIDENT REPORT

Official Law Enforcement Report - Unauthorized Dissemination is Prohibited

Incident Type: Fire / Undetermined
Agency Incident ID: 2022-1437671

Result Type: Actual BATS ID: 1437671

Agency incident id: 2022-143767] BATS ID: 1437/
Investigation Title: Harmony Estates



SFM\_0014.JPG 7/27/2022



## INCIDENT REPORT

Official Law Enforcement Report - Unauthorized Dissemination is Prohibited

Incident Type: Fire / Undetermined Agency Incident ID: 2022-1437671

Investigation Title:

Result Type: Actual BATS ID: 1437671



Harmony Estates



## Ohio



INCIDENT REPORT
Official Law Enforcement Report - Unauthorized Dissemination is Prohibited

Incident Type: Fire / Undetermined
Agency Incident ID: 2022-1437671

Result Type: Actual BATS ID: 1437671



Investigation Title:

Harmony Estates

SFM 0056.JPG 7/27/2022







Official Law Enforcement Report - Unauthorized Dissemination is Prohibited

Harmony Estates

Incident Type: Fire / Undetermined Agency Incident ID: 2022-1437671

Result Type: Actual **BATS ID: 1437671** 

Narrative(s)

Title

**Opening Report** 

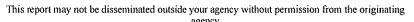
Author

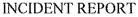
Timothy Schreadley 6147527106

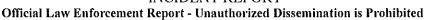
timothy.schreadley@com.state.oh.us

### Description

On Sunday July 24, 2022, the Harmony Township Fire Department was dispatched to the report of fire involving a residential structure located at 1132 Ashwood Drive, Harmony Township, Clark County, Ohio. On July 24, 2022, the Ohio Division of State Fire Marshal was contacted by the Harmony Township Fire Department, who requested an investigator to respond to conduct an origin and cause investigation. I was assigned the case by Assistant Chief Peterman, to which I responded, arriving on location at 5:04 PM on this same date. Investigator Stemen assisted with the investigation.







Incident Type: Fire / Undetermined Agency Incident ID:

2022-1437671

Result Type: Actual **BATS ID: 1437671** 

**Investigation Title:** Harmony Estates



Title

OC-S1-SFM327-Assist

**Author** 

Scott Gelbaugh


6147527106

Scott, Gelbaugh@com.state.oh.us

### Description

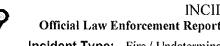
On Sunday, July 24, 2022, at approximately 16:16 hours, Assistant Chief Brian Peterman, Division of State Fire Marshal Fire & Explosion Investigation Bureau, contacted me about a fatal single-story residential structure fire that occurred at 1132 Ashwood Drive, South Charleston, Ohio 45368 in Clark County. On Monday, July 25, 2022, at approximately 08:45 hours, I arrived on scene and met with Lead Investigator Timothy Schreadley, and he briefed me about the details of the fire. While at the fire scene, I assisted with fire debris removal, fire scene reconstruction, fire pattern analysis and documentation.

The origin/cause report and information was completed by Investigator Schreadley. My portion of this investigation is complete, the case status will be maintained by Investigator Schreadley.

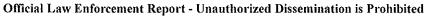


## Ohio Division of State Fire Marshal INCIDENT REPORT

Harmony Estates



Investigation Title:



Incident Type: Fire / Undetermined
Agency Incident ID: 2022-1437671

Result Type: Actual BATS ID: 1437671



Title

O&C - Origin and Cause


**Author** 

Timothy Schreadley 6147527106

timothy.schreadley@com.state.oh.us

Description

See attachment: Origin and Cause report



### **ORIGIN ANALYSIS**

For purposes of reference, the front (street) side of the structure was considered to be its west side.



Figure 1 - Street view of the structure

The structure was identified as being a 1987 Duke mobile home, approximately 14' by 80'. The unit's identification number is 3AKFB2BALSSR according to the Ohio Title of Certificate. The structure was observed to have its framework elevated and situated on concrete block pylons. The structure being elevated allowed for a sub-structure void space between the framework and the concrete pad.

The front entry door to the structure was on the north side of the structure, with a rear entry doorway located on its south side. A metal carport was attached to the north side of the structure which encompassed the front entry door. The roof consisted of wood decking and asphalt shingles. The exterior walls had a vinyl siding veneer finish.

Near the southeast corner of the structure, I observed the electric service for the structure. A metal electric meter/disconnect pedestal was observed with the numerals "1132" affixed to it. The meter had been removed and a plastic plate installed by the utility company prior to my arrival on the scene. Observation of the circuit breakers in the attached disconnect panel showed the presence of a 100-amp Main breaker and a 15-amp branch circuit breaker. Both circuit breakers were found in an "ON" position. The electrical wiring both entering and leaving the pedestal were buried conductors.



Figure 2 - View of the electric service equipment

On the south side of the structure, near its west end, I observed the natural gas service supply equipment. This consisted of a supply riser with shut-off valve, piping, and pressure regulator. The supply shut-off valve was found in an "off" position and unlocked. The gas meter had been removed prior to my arrival by the utility provider. Its condition and status are unknown.



Figure 3 - View of the natural gas service equipment

It was observed that the position of the structure's framework was displaced from its original mounting opposition. The east end of the structure was approximately 10' north of its original position. The south side of the structure, at its east end, showed evidence of pre-

fire structural damage. This was confirmed as being the result of impacts from the MRAP vehicle during the event.



Figure 4 – Pre-fire view of structural damage at southeast corner of the structure (MRAP video clip)

The movement of the structure was observed to have caused the natural gas and electrical service entrances to have stress applied to them. In observation of both service entrances, there was no observable failures which would be considered causal to this fire.

As the exterior examination was being conducted, I observed numerous remnants of law enforcement distraction and chemical agent devices around the perimeter of the structure. No determination was made by this investigator as to whether these devices had been activated or not.

The exterior examination revealed the structure had sustained significant fire damage throughout, during the fire event. There was noticeable loss of mass to the roof and wall wood framing members near the center of the structure, in the areas that were later defined as being the living room and the kitchen/dining room. Additionally, there was noticeable loss of mass to the exterior wall at the southeast corner of the structure, in the area where the MRAP had impacted the structure. Of the window and door opening that remained, all showed evidence of having had fire vent from them during the fire event.

Examination of the sub-structure void space revealed fire debris and damage to be present under the living room and kitchen/dining room areas. Observation and analysis of the fire effects/patterns visible, the damage in this space was considered to be the result of damage as result of fall-down of burning material after the loss of the floor's integrity.



Figure 5 - View of living room and kitchen/dining room areas from south side of structure

The interior examination observations generally reflected the observations which were made during the exterior observations. All the living and storage areas within the structure showed varying degrees of the fire damage. The greatest degree of damage was again observed to be to the living room and kitchen/dining room areas. This damage was observed to be to floor level, with the loss of integrity to areas of the floor in these areas.

Further examination of the fire effect/patterns observed during the interior examination provided evidence that this fire had its greatest intensity in the living room and kitchen/dining room areas and showed movement from those areas to the remainder interior areas.

To the east of the kitchen dining room area, I observed a room which was considered to be the laundry room. In this room I observed the washing machine and electric clothes dryer. Within the same room, I observed a closet which contained the natural gas fired forced air furnace and water heater. Observation of the fire effects/patterns on and surrounding these appliances, they were not considered to be causal to this fire. The laundry room showed evidence of smoke and heat damage, however had not reached full room involvement.

To the east of the laundry room, I observed a room that was considered to be a bedroom. This room had sustained severe damage during the fire event and showed evidence of reaching full room involvement.

To the east beyond the bedroom, I observed areas that were considered to be a closet and a bathroom. The bathroom had sustained substantial damage during the fire event with heat damage observed to floor level. The closet was located along the south wall of the structure, which was the wall impacted by the MRAP during the event.

The closet was also observed to contain the main electrical distribution panel for the structure. The panel and circuit breakers within had sustained significant damage during the fire event which hindered the ability to determine their pre- and post-fire condition.



Figure 6- View of the main electrical distribution panel

The interior examination proceeded to the west end of the structure. This portion of the structure had sustained significant damage during the fire event. This included some loss of mass to the structural components, as well as collapse of the roof assembly into the structure. This made it difficult to determine exact room layout on this end of the structure. The areas at this west end showed evidence of sustaining damage from full room involvement throughout.

Upon completion of the examination of the observable fire effects/patterns, coupled with witness and video information review, it was determined that this fire had its origin in the area of the dining room/living room area. With the resultant damage, a more defined area of origin could not be determined.

It was determined that this fire had rapid growth in part due to the availability for the fire to obtain oxygen. This was as result of the glass having been broken out of multiple window openings and the opening created in the southeast corner of the structure during the event.

### **CAUSE DETERMINATION**


The cause of this fire was undetermined. Upon completion of the analysis of competent sources of ignition in and around the area of origin, none were able to be eliminated. The available ignition source considered, in no particular order, were:

- Intentional human act
- A failure in the electrical system or device within of the structure

- A failure of the lithium battery of the downed unmanned aerial vehicle (drone)
- An open flame device, i.e. candle, being disrupted after impact on the structure
- Heat/spark generation from law enforcement distraction/chemical agent devices

Any of the listed ignition sources were capable of causing ignition of nearby ordinary combustibles.

If additional information becomes available, amendments to the origin and cause will be made to reflect the new information.







Official Law Enforcement Report - Unauthorized Dissemination is Prohibited

Incident Type: Fire / Undetermined
Agency Incident ID: 2022-1437671

Result Type: Actual BATS ID: 1437671

Investigation Title: Harmony Estates

STATE FIRE MARSHAL

Title

O&C - Background

Author

Timothy Schreadley

6147527106

timothy.schreadley@com.state.oh.us

### Description

On Sunday, July 24, 2022, I received assignment from Assistant Chief Peterman to respond to a structure fire located at 1132 Ashwood Drive, Harmony Township, Clark County. It was reported that there was a critical injury and a fatality at this incident. I responded and arrived on location at approximately 5:04 PM on this same date.

Upon arrival, I met with several agents from Ohio BCI and was briefed on the incident. This incident was confirmed to involve three fatalities, although not all were considered to be the result of the structure fire. This location had been the scene of a officer-involved shooting and subsequent standoff incident

It was reported that during the incident attempts were made to de-escalate the incident, which included the use of chemical agents and distraction devices. These devices had been launched/thrown through window openings of the structure at various times during the incident. Additional methods used included the use of two MRAP's (a tactical vehicle) impacting the structure. During the incident, law enforcement also employed the use of a robot and a drone. Both of these devices were unsuccessful and unrecoverable from the interior of the structure. Additional details of the law enforcement aspect of this incident will be reported by other agencies.

At 2:33 PM, a fire was reported in middle area of the structure. In speaking with Captain Jim Farquer of the Harmony Township Fire Department, he stated that fire crews had been dispatched to a holding area near the incident prior to the fire occurring. Upon notification of the fire discovery, fire apparatus approached however was held back from the incident for approximately 10 minutes. The apparatus was then allowed to proceed and set up operations on Teakwood Drive.

A handline was deployed from the fire engine, however due to this being an active shooting scene, the handline was first placed into operation by members of the SWAT team. At this point, Captain Farquer stated that there was a large amount of fire coming from the center section of the structure. He stated that there was also considerable amount of fire observed in both the east and west ends of the structure.

The deputy had been removed by law enforcement personnel around the same time as the discovery of fire. Those personnel entering the structure through the front door reported seeing a small fire burning at floor level in the kitchen/dining room area. The fire was at that time reported as about two- or three-foot square.

After the fire was extinguished, fire crews made entry into the structure and located two deceased bodies. The first was reported to be a male and was found face down in the laundry room, with his head nearest the north end of the room. The second was a female and found in a fetal position in what they referred to as a closet at the east end of the structure. This area was later defined as being the master bathroom. Both had been removed from the structure and placed in body bags prior to my arrival.





Official Law Enforcement Report - Unauthorized Dissemination is Prohibited

Incident Type: Fire / Undetermined Agency Incident ID: 2022-1437671

Investigation Title:

Result Type: Actual **BATS ID: 1437671** 



SFM Investigator Stemen assisted with the investigation on this day. A detailed excavation of the fire debris in the area of the front door was conducted. The excavation was focused on an attempt to locate the body worn camera which the deputy had worn. During this process a handgun magazine and a number of shell casings were recovered. In addition, components believed to be the remnants of camera were located, however were severely damaged during the fire event. BCI agents were advised of the items located.

Harmony Estates

The decision was collectively made with the investigators on the scene that due to the time of day and loss of natural light, the scene investigation would be suspended until the following morning. The scene was to be secured by Springfield Police Department overnight. I departed the incident location at 8:44 PM on July 24, 2022.

At 0830 hours on Monday July 25, 2022, I returned to 1132 Ashwood Drive for follow-up investigation. Upon arrival, I met with PO M. Lykins of the Springfield Police Department. He stated that the property had been secured by his agency overnight. The only person(s) who entered the scene overnight were members of the Harmony Township Fire Department, who had been called back to the scene for building material smoldering.

On this date, SFM Investigators Cunningham and Gelbaugh assisted with the scene examination, along with numerous agents from Ohio BCI. A briefing was conducted with all investigators present, during which it was decided that SFM investigators would be assisting BCI in the attempt to locate evidence related to the shooting, as well as conducting the origin and cause investigation.

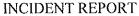
The examination began in the laundry room, the room that the body of Cole White had been located in by fire crews. A detailed excavation of the fire debris was conducted, during which a handgun was discovered on the floor near the doorway leading from the laundry room to the hallway.

The excavation continued into the bedroom located in the east end of the structure. During this process, several spent firearm casings were recovered. Continuing east into the bathroom and closet area, remnants of a blood-stained rug was discovered. The rug was located on the floor in the space that contained the bathroom sink. It was determined that this was the area the fire department had stated they had located the body of Jodie Arbuckle.

The rug remnant was documented and packaged for submission to the SFM Forensic Laboratory for analysis. All other evidentiary items discovered during this phase of the investigation were managed by agents from BCI.

The examination then proceeded to the living room and kitchen/dining room areas of the structure. This examination showed a near complete consumption of the combustible materials which had been present in these areas. The electrical branch circuit wiring was found to be severely fragmented negating any benefit of arc mapping. Large sections of flooring in both rooms had failed during the fire event which hindered accessibility to all areas of these rooms.

During the investigation, preliminary autopsy reports had been obtained from the Montgomery County Coroner's Office.





Official Law Enforcement Report - Unauthorized Dissemination is Prohibited

Incident Type: Fire / Undetermined

Agency Incident ID: 2022-1437671

Result Type: Actual BATS ID: 1437671


Investigation Title: Harmony Estates



The clothing from Arbuckle and White were packaged by the coroner's office and transported back to the scene by BCI Agent Wagner. The custody of the evidence was then transferred to me for submission to the SFM Forensic Laboratory for analysis.

During the investigation, documentation of scene was achieved with digital photographs and aerial UAS imagery. All images provide an accurate and true depiction of the conditions observed.

At 4:03 PM on July 25, 2022, the SFM investigators completed their portion of the examination and cleared the scene.





### INCIDENT REPORT

Official Law Enforcement Report - Unauthorized Dissemination is Prohibited

Harmony Estates

Incident Type: Fire / Undetermined
Agency Incident ID: 2022-1437671

Investigation Title:

Result Type: Actual BATS ID: 1437671



Title

O&C - Lab reults

**Author** 

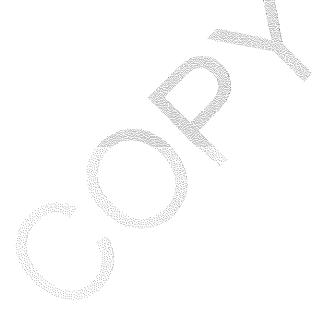
**Timothy Schreadley** 

6147527106

timothy.schreadley@com.state.oh.us

## Description

On September 2, 2022, I received the lab report on the submitted items of evidence from the SFM Forensic Laboratory. The report indicated that there were no ignitable liquids detected on the submitted items.



### INCIDENT REPORT

Official Law Enforcement Report - Unauthorized Dissemination is Prohibited

Incident Type: Fire / Undetermined
Agency Incident ID: 2022-1437671

Result Type: Actual BATS ID: 1437671

Investigation Title:

Harmony Estates



Title

O&C - Closed

Author


**Timothy Schreadley** 

6147527106

timothy.schreadley@com.state.oh.us

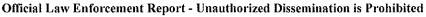
## Description

With no additional information obtained, this case will be carried as closed.









Incident Type: Fire / Undetermined
Agency Incident ID: 2022-1437671

Result Type: Actual BATS ID: 1437671



Investigation Title:

Harmony Estates

Title

O&C - Supplement

Author

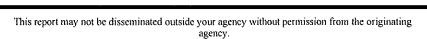
**Timothy Schreadley** 

6147527106

timothy.schreadley@com.state.oh.us

## Description

On September 14, 2022, I met with Special Agent Ward with Ohio BCI. During the meeting, I received a copy of a video of the incident which was captured by the camera on the MRAP located at the rear of the structure.



### INCIDENT REPORT

Official Law Enforcement Report - Unauthorized Dissemination is Prohibited

Incident Type: Fire / Undetermined Agency Incident ID:

2022-1437671

Result Type: Actual BATS ID: 1437671

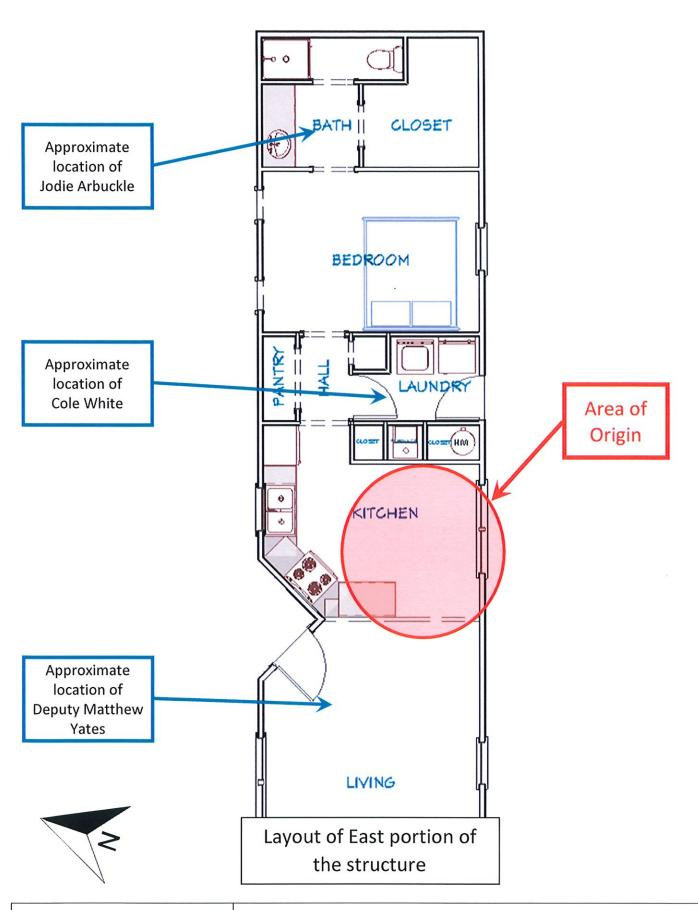
Investigation Title:

Harmony Estates



This section intentionally left blank

Investigator - Schreadley, Timothy	Date	<b>,,,,,,,,,,,,,,,,,,,,,,,,,,,,,,,,,,,,,</b>
Bureau Chief - Hobbs, Joshua	Date	



Division of State Fire Marshal Fire and Explosion

Investigation Bureau

Address: 1132 Ashwood Drive, South Charleston, Ohio

County: Clark Owner: White, Cole

2022-1437671 Investigator: T. Schreadley

Date of Incident: 07/24/2022

\*NOT TO SCALE\*



Recent Cities
South Charleston, OH (45388) (Aweather/us/oh/south-charleston/39.83,-83.63) Troy, OH (45373) (Aweather/us/oh/troy/40.04,-84.20) Lewisburg. OH (45338) (Aweather/us/oh/lewisburg/39.85,-84.54) W

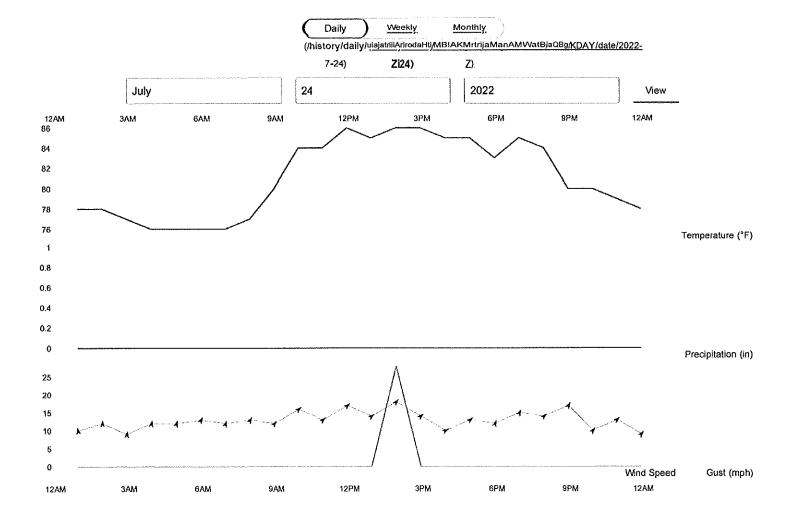
39.89 °N, 84.2 °W

#### Vandalia, OH Weather History \* A

70° JAMES M. COX DAYTON INTERNATIONAL AIRPORT STATION (/DASHBOARD/PWS/KOHVANDA147CM\_VEN=LOCALWX\_PWSDASH) | CHANGE V

#### HISTORY (/HISTORY/DAILY/US/OH/VANDALIA/KDAY)

- TODAY 1/WEATHER/US/OHA/ANDALIA/KDAY1
- HOURLY I/HOURLY/US/OHA/ANDALIA/KDAY1
- 10-DAY (/FORECAST/US/OHA/ANDALIA/KDAY)
- CALENDAR (/CALENDAR/US/OHA/ANDALIA/KDAY)
- HISTORY (/HISTORY/DAILY/US/OHA/ANDALIA/KDAY)
- WUNDERMAP JAVUNDERMAP?LAT=39.891&LON=-84.1991



## **Summary**

Temperature (°F)	Actual	Historic Avg.	Record	•
High Temp	86	85.8	103	
Low Temp	76	66.1	50	

Temperature (°F)	Actual	Historic Avg.	Record	
Day Average Temp	81	75.9	-	
Precipitation (in)	Actual	Historic Avg.	Record	
Precipitation (past 24 hours from 11:56:00)	0.06	4.80	-	
Dew Point (°F)	Actual	Historic Avg.	Record	
Dew Point	72,04	_	•	
High	74	-	-	
Low	68	•	-	
Average	72.04	•	-	
Wind (mph)	Actual	Historic Avg.	Record	<b>A</b>
Max Wind Speed	18	-	•	
Visibility	10	•	-	
Sea Level Pressure (in)	Actual	Historic Avg.	Record	
Sea Level Pressure	28.96	•	<u>.</u>	
Astronomy	Day Length	Rise	Set	•
Actual Time	14h 30m	6:29 AM	8:59 PM	
Civil Twilight		5:58 AM	9:30 PM	
Nautical Twilight		5:19 AM	10:08 PM	
Astronomical Twilight		4:36 AM	10:51 PM	
Moon: waning crescent		2:45 AM	6:17 PM	

# **Daily Observations**

Time	Temperature	Dew Point	Humidity	Wind	Wind Speed	Wind Gust	Pressure	Precip.	Condition
12:56 AM	78 °F	68 °F	71 %	s	10 mph	0 mph	28.96 in	0.0 in	Mostly Cloudy
1:56 AM	78 °F	69 °F	74 %	s	12 mph	0 mph	28.94 in	0.0 in	Cloudy
2:56 AM	77 °F	69 °F	76 %	s	9 mph	0 mph	28.93 in	0.0 in	Cloudy
3:56 AM	76 °F	70 °F	82 %	s	12 mph	0 mph	28.93 in	0.0 in	Mostly Cloudy
4:56 AM	76 °F	71 °F	85 %	SSW	12 mph	0 mph	28.93 in	0.0 in	Partly Cloudy
5:56 AM	76 °F	71 °F	85 %	SSW	13 mph	0 mph	28.93 in	0.0 in	Cloudy
6:56 AM	76 °F	72 °F	87%	ssw	12 mph	0 mph	28.93 in	0,0 in	Cloudy
7:56 AM	77 <i>°</i> F	72°F	84 %	SSW	13 mph	0 mph	28.93 in	0.0 in	Cloudy
8:56 AM	80 °F	72 °F	76 %	sw	12 mph	0 mph	28.94 in	0.0 in	Cloudy
9:56 AM	84 °F	73 °F	69 %	sw	16 mph	0 mph	28.93 in	0.0 in	Mostly Cloudy
10:56 AM	84 °F	74 °F	72 %	sw	13 mph	0 mph	28.94 in	0.0 in	Cloudy
11:56 AM	86 °F	74 °F	67 %	sw	17 mph	0 mph	28.94 in	0.0 in	Cloudy
12:56 PM	85 °F	73 °F	67 %	sw	14 mph	0 mph	28.93 in	0.0 in	Cloudy
1:56 PM	86 °F	72 °F	63 %	sw	18 mph	28 mph	28.91 in	0.0 in	Cloudy
2:56 PM	86 °F	73 °F	65 %	sw	14 mph	0 mph	28.92 in	0.0 in	Cloudy
3:56 PM	85 °F	73 °F	67 %	wsw	10 mph	0 mph	28.92 in	0.0 in	Cloudy
4:56 PM	85 °F	73 °F	67 %	sw	13 mph	0 mph	28.89 in	0.0 in	Cloudy

Time	Temperature	Dew Point	Humidity	Wind	Wind Speed	Wind Gust	Pressure	Precip.	Condition
5:56 PM	83 °F	74 °F	74 %	SSW	12 mph	0 mph	28.85 in	0.0 in	Light Rain
6:56 PM	85 °F	73 °F	67 %	SSW	15 mph	0 mph	28.84 in	0.0 in	Cloudy
7:56 PM	84 °F	71 °F	65 %	sw	14 mph	0 mph	28.86 in	0.0 in	Cloudy
8:56 PM	80 °F	73 °F	79 %	SSW	17 mph	0 mph	28.85 in	0.0 in	Cloudy
9:56 PM	80 °F	73 °F	79 %	sw	10 mph	0 mph	28.87 in	0.0 in	Cloudy
10:56 PM	79 °F	73 °F	82 %	sw	13 mph	0 mph	28.88 in	0.0 in	Mostly Cloudy
11:56 PM	78 °F	73 °F	84 %	sw	9 mph	0 mph	28.88 in	0.0 in	Partly Cloudy

#### Evidence Receipt for Case #: 2022-1564

Agency:

Ohio BCI

Prepared By:

Special Agent Wagner (#80)

Case Date:

Jul 24, 2022

Officer Involved Critical Incident

Offense(s): Victim(s): Witness(es): Suspect(s):

Scene #:

Evidence # Item Description

Montgomery County Coroners Office 361 W Third Street, Dayton, OH 45402 Scene Address:



Date/Time

Collected By

1	Paper Bag containing General Clothing Quantity:  1; Clothing fragments from Jodie Arbuckle	From Autopsy of Jodie Arbuckle	Kevin Wagner	Jul 25, 2022
5	Paper Bag containing General Clothing Quantity: 1; Shirt, bandanna, 2 pants, belt, 2 shoes, 2 socks, 2 gloves from autopsy of Cole White	From autopsy of Cole White	Kevin Wagner	Jul 25, 2022

Location

Released By	Released To	Date/Time
Special Agent Wagner (#80)	Fire Marshal Schreadley	Jul 25, 2022 12:45



#### FORENSIC LABORATORY REPORT

Date Reported: 8/2/2022

To: Timothy L. Schreadley

SFM Inv. Bureau

**Re:** FL Case No: 22-0337

Agency Case Number: 2022-1437671 Incident Date: 07/24/2022 Owner: Cole M White

Occupant:

Cole M White

Incident Location:

1132 Ashwood Dr, S. Charleston, Clark County

Sul	bmitted by: Karen M. Corwin on 07/26/2022	Test(s)
1	Paper bag w/ can w/ clothing from Jodie Arbuckle	Α
2	Fire debris bag w/ bloody pants on master bath floor	Α
3	Qt. can w/ L Sock of suspect	Α
4	Qt. can w/ R Sock of suspect	Α
5	Qt. can w/2 gloves from suspect	Α
6	Qt. can w/ Bandanna from suspect	Α
7	Gal. can w/ outer Pants and Belt from suspect	Α
8	Gal. can w/ Shirt worn by suspect	A
9	Gal. can w/ inner Pants worn by suspect	A
10	Fire debris bag w/R shoe worn by suspect	Α
11	Fire debris bag w/ L Shoe worn by suspect	Α

#### Results/Interpretations:

No ignitable liquid was detected in exhibits #1 through 11.

Respectfully submitted,

Christa Rajendram

Examination data supporting laboratory conclusions are maintained by the SFM Forensic Laboratory and will be made available for review upon request. Please mail all subpoenas to the address below or deliver via Licking County Sheriff Department.

Ohio Division of State Fire Marshal Forensic Lab Date: August 04, 2022 Lab Case:22-0337 Agency Case:2022-1437671

Examination data supporting laboratory conclusions are maintained by the SFM Forensic Laboratory and will be made available for review upon request. Please mail all subpoenas to the address below or deliver via Licking County Sheriff Department.



#### **EVIDENCE SUBMISSION FORM**

**Rush Priority:** 

Fatality - Rush

Agency Case No: 2022-1437671

Owner(s):

White, Cole M

Occupant(s): White, Cole M

FL Case No: 22-0337

Incident Location: 1132 Ashwood Dr, S. Charleston, Clark County

Incident Type/Loc: Fire / Mobile Home

Date of Incident: 07/24/2022

Date of Collection: 07/25/2022

#### LIST OF LABORATORY TESTS

A) Test for Ignitable Liquid

P) Physical/Microscopic Exam

O) Others (specify in remarks section)

E) Test for Explosive

L) Latent Print Development

VA) Forensic Video/Audio Exam

J) Elemental/Chemical Exam

M) Meth Lab

X) Comparison to Another Exhibit

TEST(S)

C) Mobile Device / Cell Phone

#### LIST OF EVIDENCE SUBMITTED:

2 3 4 5 6 7 8 9	Paper bag w/ can w/ clothing from Jodie Arbuckle Fire debris bag w/ bloody pants on master bath floor Qt. can w/ L Sock of suspect Qt. can w/ R Sock of suspect Qt. can w/ 2 gloves from suspect Qt. can w/ Bandanna from suspect Gal. can w/ outer Pants and Belt from suspect Gal. can w/ Shirt worn by suspect Gal. can w/ inner Pants worn by suspect Fire debris bag w/ R shoe worn by suspect Fire debris bag w/ L Shoe worn by suspect	A A A A A A A	
--------------------------------------	---	---------------------------------	--

Investigator:

Timothy L. Schreadley

Submission Mode: Transported

Agency:

SFM Inv. Bureau

Address:

8895 E Main St.

Reynoldsburg, OH 43068

Phone: 614-752-7106

Evidence Received at Forensic Laboratory

Date: 07/26/2022

**Time:** 1:33 pm



FL Case No: 22-0337

#### **EVIDENCE SUBMISSION FORM**

**Rush Priority:** 

Fatality - Rush

Agency Case No: 2022-1437671

Submission Mode: Transported Investigator: Timothy L. Schreadley

Agency:

SFM Inv. Bureau

Address:

8895 E Main St.

Reynoldsburg, OH 43068

Phone: 614-752-7106

Evidence Received at Forensic Laboratory

Date: 07/26/2022

**Time:** 1:33 pm

ISSUING ONLY CLARK RESIDENT ONLY CLARK

**ORIGINAL MOBILE HOME** 

188UE DATE 06/05/2014

IDENTIFICATION NUMBER 3AKFB2BALSSR

PURCHASE PRICE \$5,500.00 EXEMPT

RODY TYPE MODEL BH

MODEL DESCRIPTION

MAKE DESCRIPTION

MILEAGE OH 1200110013

NO ODOM

EVIDENCE

CONVERBION 14X80 ERAND(8)

MLO BRAND

CHANTER

COLE M. WHITE

1132 ASHWOOD DR **SOUTH CHARLESTON, OH 45368** 

PREVIOUS OWNER

S. JEANANN EICHHORN EST BY DEANNA L ARBUCKLE EXEC

1132 ASHWOOD DR. SOUTH CHARLESTON, OH 45368

LIEN DISCHARGE

LIEN DISCHARGE

Lienholder

Licaholder

Authorized signature

date

Authorized signature

CLERK LIEN CANCELLATION

Deputy Clerk

date

WITNESS MY HAND AND OFFICIAL SEAL THIS



% 123028356

CLERK OF COURTS



### **Incident Report: 6708**

#### **Basic Information**

**Incident Number** 

Date/Time

Exp # Incident Type

6708

07/24/2022

121 - Fire in mobile home used as fixed residence

Times:

Dispatch/Alarm

**Enroute** 

Arrival

Controlled

**Last Unit Cleared** 

07/24/22 14:35:00

07/24/22 14:35:00 07/24/22 14:45:00

07/24/22 18:39:00

Location:

1132 ASHWOOD DR, SOUTH CHARLESTON, OH 45368

**Details** 

Alarms: Shift:

1

**District:** 

Township:

**HARMONY** 

Station:

**Census Tract:** 

**Property Use:** 

**Haz Mat Release:** 

419 - 1 or 2 family dwelling

**Mixed Use Property:** 

**Detector Status:** 

Estimated Dollar Value and Losses

PRE-INCIDENT VALUES

LOSSES

**Property** 

**Contents** 

#### **Incident Actions**

- 86 Investigate
- 11 Extinguishment by fire service personnel
- 12 Salvage & overhaul
- 81 Incident command

#### **Mutual Aid**

Type of Aid: 1 - Mutual aid received

**Agency: SPRINGFIELD TOWNSHIP** 

FDID:

12123

Custom Department Identifier:
Agency's Incident Number:

Mutual Aid Purpose: Supply water and manpower

TIMES					
Notify Arrival Cleared Cancel					

	Apparatus	Personnel
Fire		
EMS		
Rescue		
Other		· · · · · · · · · · · · · · · · · · ·

#### **Responding Apparatus and Personnel**

E76

Primary Use at this Incident: 1

ncident: 1 - Suppression

Dispatch Enroute Arrival Cleared In Quarters

07/24/22 14:35:00 07/24/22 14:35:00 07/24/22 14:45:00 07/24/22 18:39:00

Personnel Responding on: E76

Farquer Jim,

FIRE CAPTAIN

Paul, Matt

FIRE LIEUTENANT

McCutcheon, Chris

CHIEF

T76

Primary Use at this Incident:

0 - Other

Dispatch

Enroute

Arrival

Cleared

In Quarters

07/24/22 14:35:00 07/24/22 14:35:00 07/24/22 14:45:00

07/24/22 18:39:00

Personnel Responding on: T76

Schmid, Scott

FIREFIGHTER

Actions Taken by Apparatus

Apparatus: E76

Apparatus: T76

Apparatus and Personnel Counts

### **Fire Details Property Details Total Number of Buildings Involved in Fire:** 1 **Acres Burned:** Is it a Residential Property?: True .00 If True, Number of Residential Units: 1 **Ignition** Area of Origin: **UU** - Undetermined **UU** - Undetermined Type of Material: 53 - Blasting agent, primer cord, black powder fuse **Heat Source: Cause of Ignition:** 1 - Intentional Item First Ignited: **UU - Undetermined** Factors Contributing to Ignition 00 - Factors contributing to ignition, other Human Factors Contributing to Ignition N - None Foam A Usage: Foam B Usage: Water Usage: 7000 Suppression Factors 200 - Act or omission, other **Equipment Details Equipment Involved:** Serial Number: Brand: Model: Year: **Equipment Power Source: Equipment Portability: Structure Fire Details**

Structure Type:1 - Enclosed buildingMain Floor Size:Building Status:2 - In normal use70X14

Structure Details

Building Height - A	bove Grade: 1		OR		
Building Height - B	elow Grade: 0		980 <b>Sq. Ft.</b>		
<u>Fire Origin</u>			Number of Stori	ies Damaged by Flames	
Floor of Origin:	1		Minor:	Heavy:	
<b>Fire Spread:</b> 4 - Confined to building of origin		Significant:	Extreme:		
<u>Flame Spread</u>					
Item Contributi	ng to Spread:	UU - Undeter	mined		
Material Contrib	outing to Spread:	UU - Undeter	rmined		
	West Administration of the Control o	Detect	ors		
Detector Presence:	U - Undetermi	ned			
<u>Detector Details</u>					
Туре:		Po	wer:		
Operation:		Efi	fectiveness:		
Detector Failure Re	eason:				
	AES - At	ıtomatic Exti	nguishing System		
AES Presence:	N - None Present				
AES Details	•				
Type:				Number of Sprinklers	
Operation:					
AES Failure Reason	ո։				
		Owner Perso	n / Entity		
		Insurance	Policies		
Policy Type	Compar	ny Name	Policy Nur	nber	

Civilian Casualties		
27 Year Old Male		
Injury Date Cause of Injury	Severity	
	5 - Death	
Activity When Injured:		
Primary Apparent Sympton	ms:	
Primary Body Part Injured	:	
Location at Start:		
General Location When In	jured:	
Story at Start of Incident:	Story Where Injury Occurred:	
Specific Location When Inj	jured:	
47 Year Old Female		
Injury Date Cause of Injury	Severity	
	5 - Death	
Activity When Injured:		
Primary Apparent Sympton	ms:	
Primary Body Part Injured	l <b>:</b>	
Location at Start:		
General Location When In	jured:	
Story at Start of Incident:	Story Where Injury Occurred:	

**Specific Location When Injured:** 

Status	
Status	

**Case Status:** 

**Material Availability:** 

**Entry Method:** 

**Entent of Fire on Arrival:** 

**Ignition** 

**Ignition Device Container:** 

**Ignition Device:** 

**Ignition Device Fuel:** 

**Narratives** 

Title: Structure Fire

#### Narrative:

Called to 1132 Ashwood Dr, South Charleston, Oh 45368 on 11/24/2022 at 10:57 to stand by/assist Law enforcement on active shooter. Engine 76 was on scene at staging area at 11:22. There was report of one Deputy down inside of residence. The shooter and one additional person was also in the residence. law enforcement was able to make entry at approximately 14:30. Fire in the residence was reported at 14:35 by law enforcement. Due to the fact the that scene was not yet secure , fire apparatus was not allowed to approach until approximately 14:45. upon arrival of Engine 76, there was a large amount of fire coming from the center of the structure through the roof and rear of the structure. Two 1 3/4 hand lines laid to extinguish fire. Approximately 7000 Gal of water used to extinguish fire and for overhaul. Harmony Township Fire units remained on scene until 18:39. Ohio BCI and State Fire Marshals office are in charge of the investigation.

	Authorization
Report Completed: 7/24/2022	
Member Making Report: Member Making Report Assignm	McCutcheon, Chris
Officer In Charge: Officer In Charge Assignment:	McCutcheon, Chris
Reviewed Rv	Reviewed Date: